

UN-GGIM:Americas

REGIONAL COMMITTEE OF UNITED NATIONS ON GLOBAL GEOSPATIAL INFORMATION MANAGEMENT FOR THE AMERICAS

> Mónica Aguayo Executive Secretary Monica.aguayo@inegi.org.mx



United Nations Committee of Experts on Global Geospatial Information Management

Content

UN-GGIM:Americas

Member Countries

Working Groups

Caribbean Project



United Nations Committee of Experts on Global Geospatial Information Management

UN-GGIM:Americas



United Nations Committee of Experts on Global Geospatial Information Management

Introduction

- On August 23, 2013, the Regional Committee of the UN Global Geospatial Information Management for the Americas (UN-GGIM:Americas) was created.
- This new regional body replaces the Permanent Committee for Geospatial Data Infrastructure of the Americas (PC-IDEA).

"The new regional committee will be aligned to the global architecture, which will better address regional and global challenges especially in the context of sustainable development and humanitarian assistance".

Mr. Stefan Schweinfest,

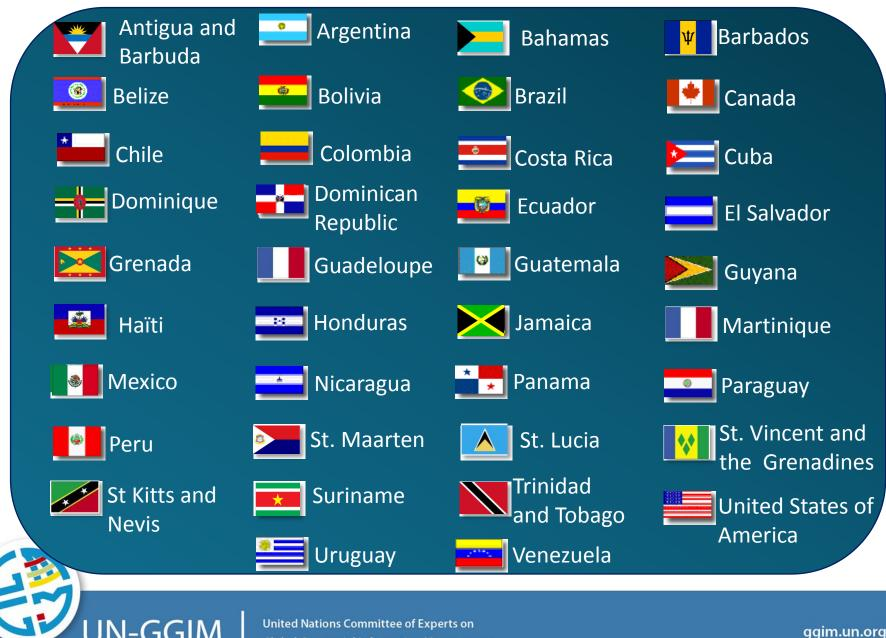
Director of the United Nations Statistics Division

10th UNRCC-A



United Nations Committee of Experts on Global Geospatial Information Management

Country Members



Global Geospatial Information Management



1st Session of UN-GGIM:Americas

The First Session was held in Mexico City during the Latin America Geospatial Forum on September 2014. With the presence of 32 American Countries. France and Spain as observers.



United Nations Committee of Experts on Global Geospatial Information Management

N-GGIM

1st Session of UN-GGIM:Americas

- Representatives of the following international and regional organizations attended the meeting: Geocentric Reference System for the Americas (SIRGAS for its acronym in Spanish) GeoSUR, Pan American Institute of Geography and History (PAIGH), the Caribbean Disaster Emergency Management Agency (CDEMA), Urban and Regional Information Systems Associations for the Caribbean (URISA Caribbean Chapter), Association of Caribbean States (ACS) and the Open Geospatial Consortium (OGC).
- Presentations of the new Working Groups were carried out by their coordinators and Member countries were distributed.
- The working groups' coordinators led sessions with their new members to give continuity for planning objectives, steps and responsibilities distribution.



Working Groups

Working Groups	Coordinator	Member Countries
1. WG on the Integration of Statistical and Geospatial Information	Colombia – Statistical and Geospatial Organisms.	<u>Geospatial:</u> Colombia, Argentina, Jamaica, Antigua and Barbuda, Haiti, Granada and St Maarten. <u>Statistical:</u> Argentina, Chile, Cuba, Ecuador, El Salvador, Panama, Dominican Republic, Suriname.
2. WG on access and use of geospatial information for disaster risk reduction and climate change	El Salvador	El Salvador, Honduras, Guatemala, Dominique, Guyana, Martinique, Dominican Republic, Chile, Canada, Jamaica and Brazil. Organisms: CDEMA
3. WG on Standards and Technical Specifications	Mexico	Chile, Argentina, Barbados, Colombia, St. Kitts & Nevis, Ecuador, Antigua and Barbuda, Nicaragua, Peru, Guyana, El Salvador, Panama and Haiti.



Working Groups

Working Groups	Coordinator	Member Countries
4. WG on Promotion and Evaluation of Spatial Data Infrastructure.	Chile	Chile, Cuba, Dominica, Haiti, Guyana, Peru, Paraguay, Panama, Nicaragua, Jamaica, Ecuador, United States, Granada, Bahamas, Barbados, Canada, Antigua and Barbuda, Martinique, Uruguay and Brazil Organisms: UN-GGIM Secretariat, URISA Caribbean
5. WG on International Coordination and Cooperation	Mexico	Chapter. Antigua and Barbuda, Bahamas, Barbados, Cuba, Dominique, Grenada, Guadeloupe, Guyana, Haïti, Jamaica, Martinique, Dominican Republic , Saint Lucia, Saint Kitts and Nevis, Saint Vincent and the Grenadines, St. Maarten, Suriname and Trinidad and Tobago. Organisms: ACS; INEGI; AMEXCID, CDEMA; URISA Caribbean Chapter; UWI; University of Guyana

UN-GGIM

Thematic diagnosis for the Americas

Diagnosis of the geospatial information management across the Americas.

The coordinators of each working group, prepared a module for a joint questionnaire, which was distributed last June 2015 to analyze and present results at the Second Session in the following topics:

Integration of Statistical and Geographical Information

Access and Use of Geospatial Information Risk Reduction and Climate Change.

Standards and Technical Specifications.

Promotion and Assessment of Spatial Data Infrastructure.



United Nations Committee of Experts on Global Geospatial Information Management

Join Action Plan

Coordinated efforts between PAIGH, SIRGAS, GeoSUR and UN-GGIM: Americas to:

- Harmonize and accelerate, in a coordinated and effective way the Spatial Data Infrastructure development in the Americas.
- Strengthen the implementation of the Global Geodetic Reference Frame in the continent.
- Integrating the continuous 1:250,000 of the region to meet the Sustainable Development Goals



UN-GGIM:Américas

COMITÉ REGIONAL DE LAS NACIONES UNIDAS SOBRE LA GESTIÓN GLOBAL DE INFORMACIÓN GEOESPACIAL PARA LAS AMÉRICAS










United Nations Committee of Experts on Global Geospatial Information Management

Caribbean Project

Project for the strengthening of Spatial Data Infrastructures in the Caribbean





Cooperation for the Caribbean Region

Agreement between the Mexican Ministry of Foreign Affairs, the National Institute of Statistics and Geography (INEGI), and the Association of Caribbean States (ACS), in the amount of 4.5 million US Dollars.

Signed at the ACS Summit in Merida, Mexico – April 2014

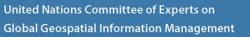




United Nations Committee of Experts on Global Geospatial Information Management

Participating Countries

United Nations Committee of Experts on Global Geospatial Information Management ggim.un.org			
10. Guyana			
9. Guadeloupe	19. Trinidad & Tobago		
8. Grenada	18. Suriname		
7. República Dominicana	17. St. Vincent & the Grenadines		
6. Dominique	16. St. Maarten		
5. Cuba	15. St. Lucia		
4. Belize	14. St Kitts & Nevis		
3. Barbados 🛛 🖞	13. Martinique		
2. Bahamas	12. Jamaica		
1. Antigua & Barbuda	11. Haïti		



Project Components

1. Diagnostic Phase

2. Capacity Building - UN-GGIM

3. Infrastructure:

Strengthening of the Geodetic Network Map of Land Cover Geomatics Solution



United Nations Committee of Experts on Global Geospatial Information Management

1. Diagnostic phase


Questionnaires and consultations with countries & institutions

• Deliverable: diagnostic report and evaluation

Constitution of the Technical Advisory Committee

Meetings to define capacity building & infrastructure strategy

- Panama City, 13 February 2015
- New York, 6 August 2015



N-GGIM

Cuestionario de diagnóstico





MANAGEMENT AGENCY

Resilient States - Safer Lives





AGENCIA MEXICANA DE COOPERACIÓN INTERNACIONAL PARA EL DESARROLLO

DE ESTRDÍSTICA Y GEOGRAFÍA





UNIVERSITY of GUYANA

United Nations Committee of Experts on Global Geospatial Information Management

2. Capacity Building Courses

GEODESY

By Dr. Keith Miller- UWI INEGI Headquarters, December 2014 Participation of 15 country representatives

STANDARDS

By Dr. Trevor Taylor – OGC UN Headquarters, 2-3 August 2015 Participation of 17 country representatives





mmittee of Experts on

2. Incorporation to UN-GGIM

- UN-GGIM 4 New York, August 2014
- UN-GGIM: Américas/LAGF Mexico City, September 2014
- UN-GGIM 5 New York, August 2015

JN-GGIM



United Nations Committee of Experts on Global Geospatial Information Management

3. Infrastructure

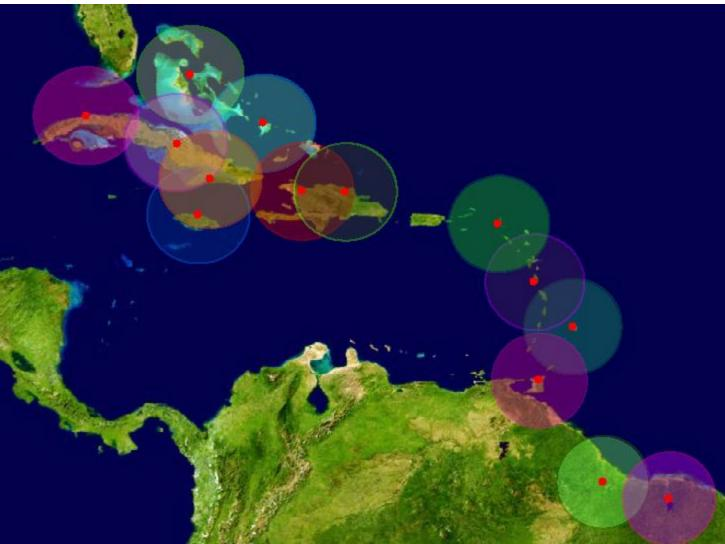


United Nations Committee of Experts on Global Geospatial Information Management

Strengthening of the Geodetic Network Proposed locations of GNSS stations

Location	Stations
Bahamas	2
Barbados	1
Cuba	3
Dominica	1
St. Vincent and the Grenadines	1
Haïti	1
Jamaica	1
Sint Maarten	1
República Dominicana	1
Suriname	1
Trinidad & Tobago	1
TOTAL	14

JN-GGIM




United Nations Committee of Experts on Global Geospatial Information Management

Currently in bidding process

36 GNSS receivers

JN-GGIM

14 GNSS Stations



Regional Data Processing Center

MoU signed with the University of the West Indies (UWI):

Physical space and trained staff (operation & maintenance)

Regional connectivity and data access to all countries

Capacity building and technical advice



United Nations Committee of Experts on Global Geospatial Information Management

Land cover map



United Nations Committee of Experts on Global Geospatial Information Management

Aim: a current land cover map of the Caribbean



JN-GGIM

Expected Results

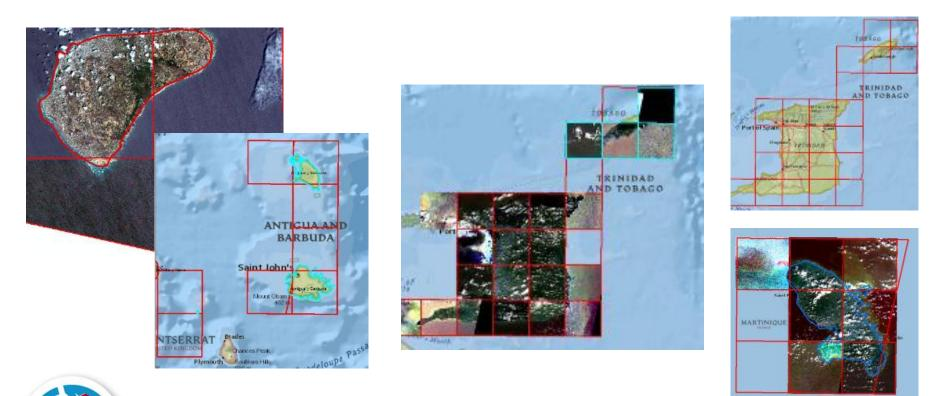
- Full regional coverage, with adequate spatial and spectral resolutions
- Harmonization of land cover classification systems
- National and regional land cover cartography

United Nations Committee of Experts on Global Geospatial Information Management

Sources: satellite imagery

- 1,138 Rapid Eye satellite images covering 220,474 km² were acquired, corresponding to 16 island countries in the Caribbean region.
- Image resolution is 5.3 m; 5-bands, in color

JN-GGIM




United Nations Committee of Experts on Global Geospatial Information Management

MoU between INEGI and NASG

NAGS from China is providing Satellite Images of higher resolution (2.4m), ideal for smaller Caribbean islands, for the following Countries:


Barbados; St. Maarten; St. Lucia; Saint Kitts and Nevis; St. Vincent and the Grenadines; Trinidad and Tobago; Bahamas; Dominica; Grenada; Martinique; Antigua and Barbuda and Guadeloupe.



GGIA

Satellite Imagery delivered to Caribbean Countries

Visits to the region – March 2015 and UN-GGIM-5 – New York, August 2015



Cuba

N-GGIM



Trinidad & Tobago

Barbados

United Nations Committee of Experts on Global Geospatial Information Management



Saint Lucia

Antigua and Barbuda

Barbados

Trinidad and Tobago



Grenada

UN-GGIM

Saint Vincent and the Grenadines

Dominica

Bahamas

United Nations Committee of Experts on Global Geospatial Information Management



Dominican Republic

Jamaica

Sint Maarten

Saint Kitts and Nevis



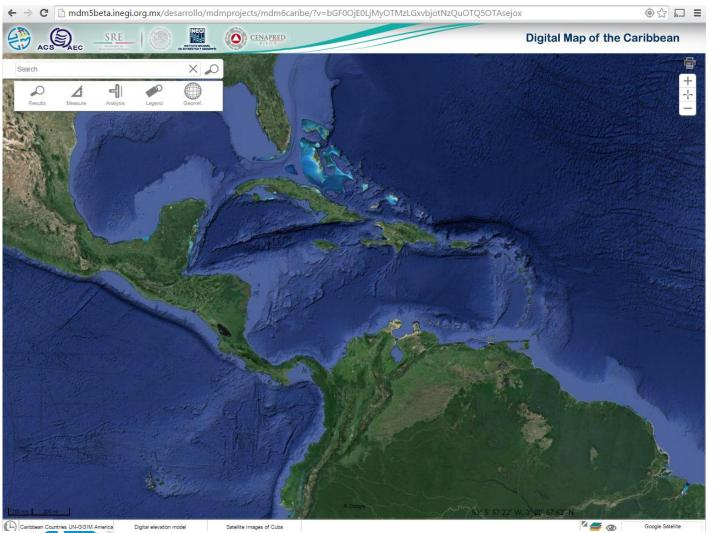
United Nations Committee of Experts on Global Geospatial Information Management

Geomatics Solution



United Nations Committee of Experts on Global Geospatial Information Management

Digital Map of the Caribbean



Possible Layers:

- Land cover
- Vulnerability
- Disaster

management

- Relief/topography
- Hydrography
- Economic data
- Census data
- Cadastre

United Nations Committee of Experts on Global Geospatial Information Management

UN-GGIM

Future Actions



United Nations Committee of Experts on Global Geospatial Information Management

1. Continue capacity building phase

Upcoming Training Events

- ✓ Course on Cartography. Mexico 2015
- ✓ Course on Spatial Data Infrastructures Saint Lucia −2016
- Course in Remote Sensing and digital classification of vegetation systems Cuba –
 2016
- ✓ Workshop on operation of geodetic equipment Trinidad & Tobago −2016.
- ✓ Course on Geomatics Solutions. Trinidad & Tobago 2016
- ✓ UN-GGIM 6 New York 2016
- ✓ LAGF Mexico 2016



2. Acquisition of informatics equipment

Servers





Work Stations



Computers





United Nations Committee of Experts on Global Geospatial Information Management





REGIONAL COMMITTEE OF UNITED NATIONS ON GLOBAL GEOSPATIAL INFORMATION MANAGEMENT FOR THE AMERICAS



International Geospatial Week Mexico City 9-13 NOVEMBER 2015





UN-GGIM:Americas

REGIONAL COMMITTEE OF UNITED NATIONS ON GLOBAL GEOSPATIAL INFORMATION MANAGEMENT FOR THE AMERICAS

> Mónica Aguayo Executive Secretary Monica.aguayo@inegi.org.mx

United Nations Committee of Experts on Global Geospatial Information Management

UN-GGIM